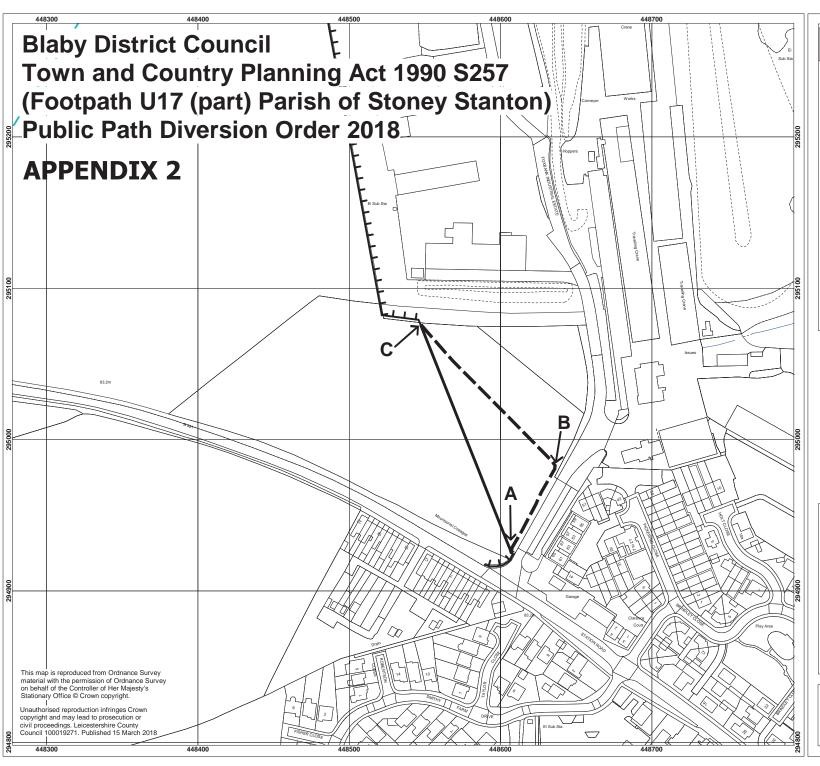
### **Legal Orders Confirmed Since October 2018**

	Order Making				
Order No.	Authority	Paths	Settlement	Notes	Appendix
2.45	5				
2467	Blaby District Council	Footpath U17	Stoney Stanton	Town & Country Planning Act Order to enable housing development to take place.	2
2478	Leicestershire County Council	Footpath A86	Church Langton	Highways Act Order to allow landowner to develop landscaped nature area.	3
2498	Blaby District Council	Footpath U80	Sharnford	Town & Country Planning Act Order to enable housing development to take place.	4
2385	Leicestershire County Council	Footpaths W67 & W68	Leire	Highways Act Order to allow landowners to better manage their land	5







Footpath to be diverted



Replacement Footpath

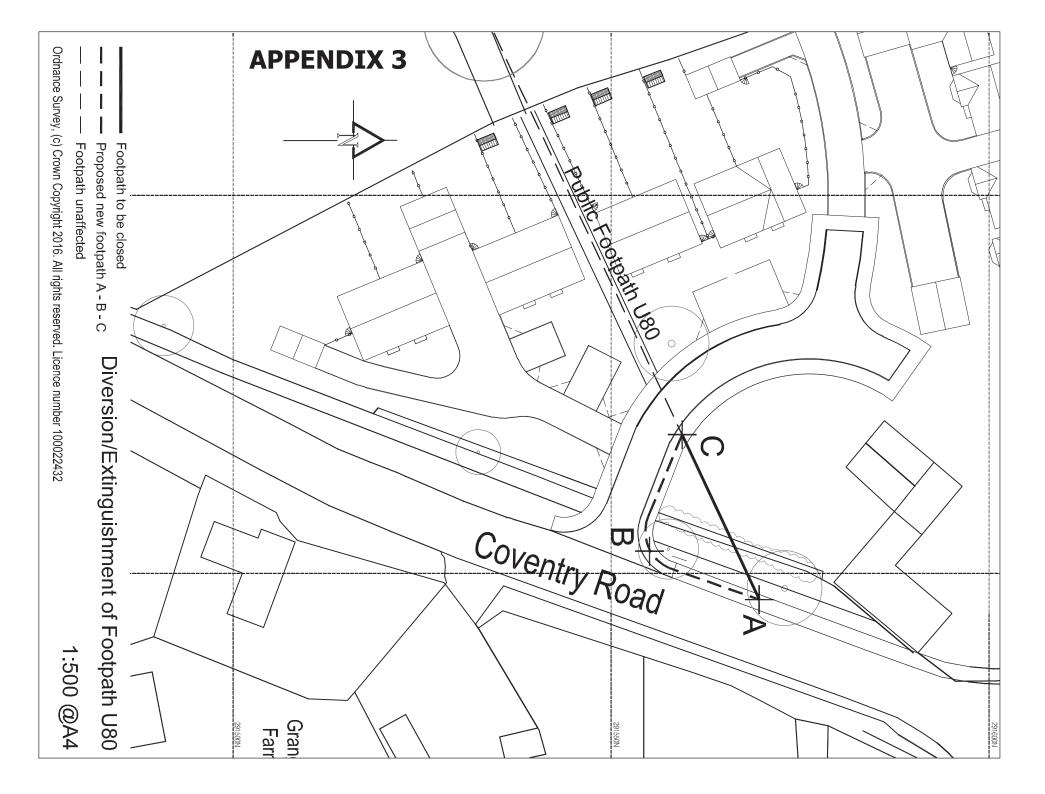


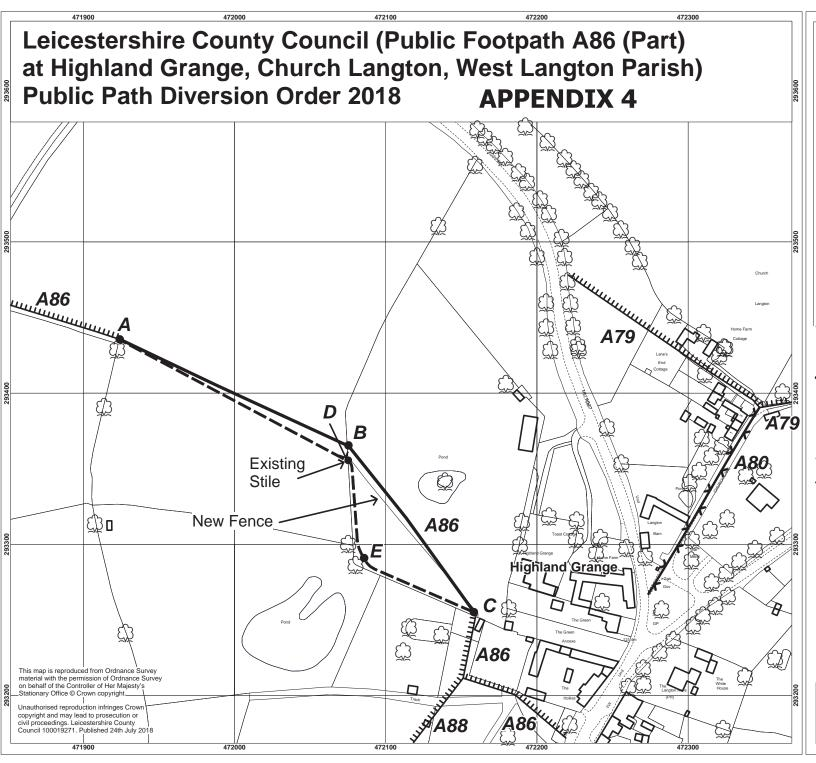
Unaffected Footpaths

Environment & Transport Department, County Hall, Glenfield, Leicestershire LE3 8RJ email footpaths@leics.gov.uk Director Ann Carruthers



**Plan No.2467** 







Key

Footpath to be diverted A-B-C

A-D-E-C

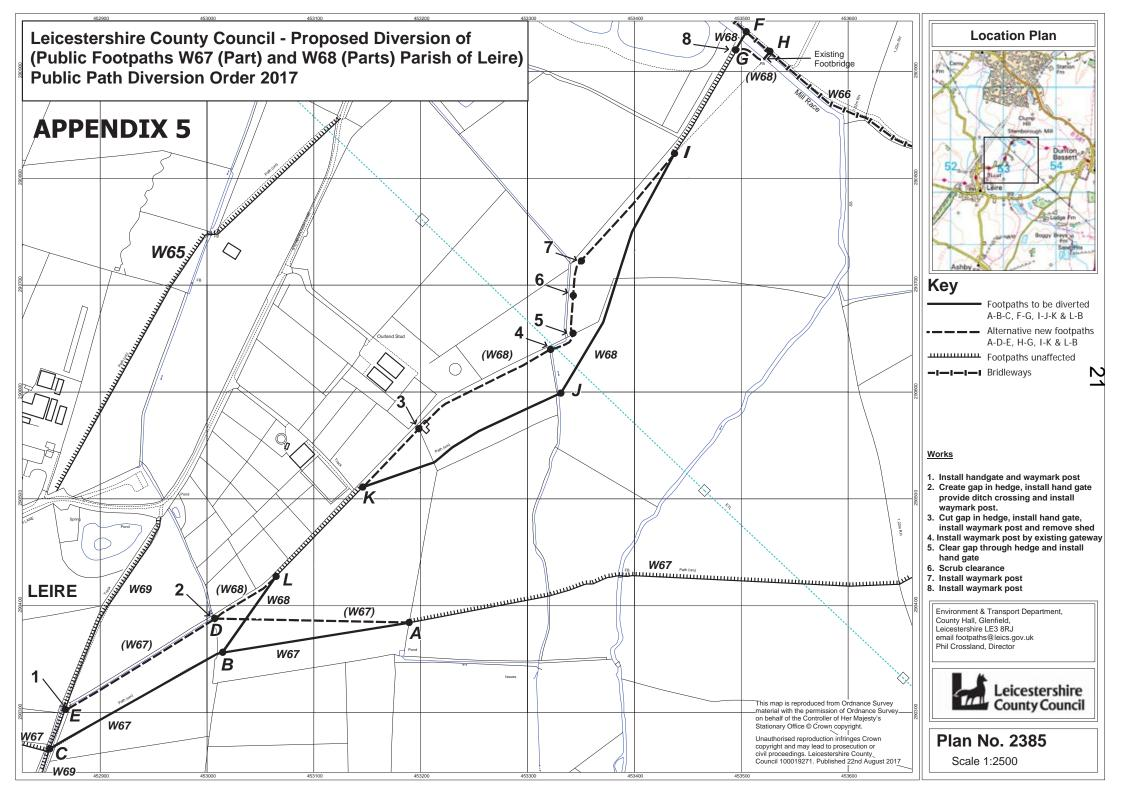
Footpaths unaffected

Byway open to all traffic

Environment & Transport Department, County Hall, Glenfield, Leicestershire LE3 8RJ email footpaths@leics.gov.uk Director, Ann Carruthers



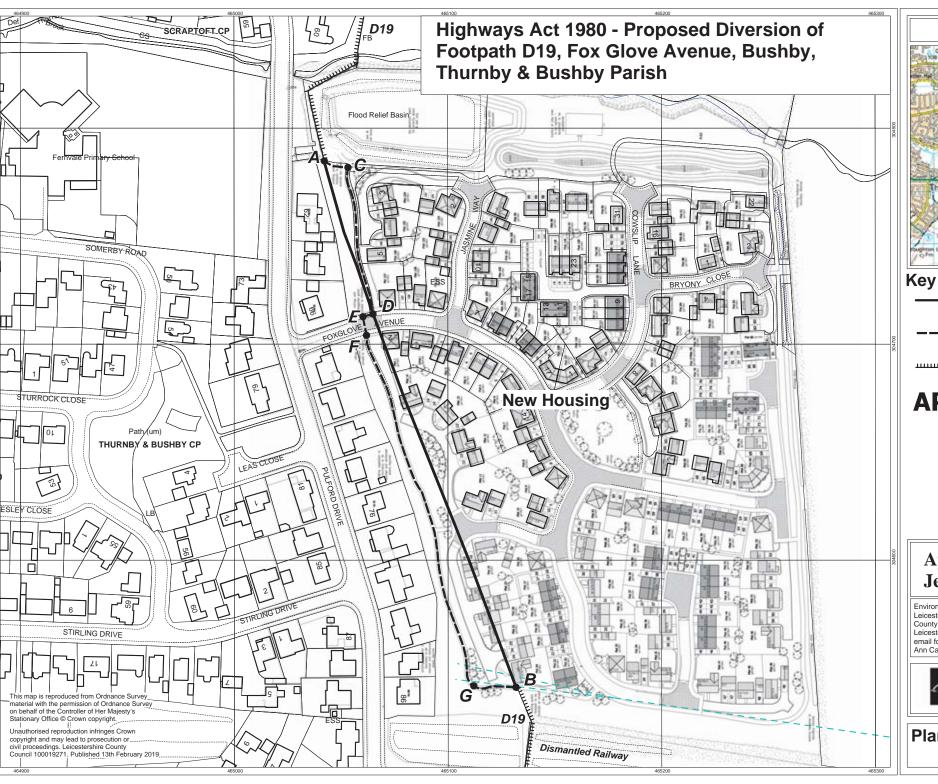
**Plan No. 2478** 



## **APPENDIX 6**

# New Legal Order Applications Since Oct

Order No.	Order Making Authority	Paths	Settlement	Notes	Appendix
	Leicestershire County Council	Footpath D19	Bushby	Originally a Town & Country Planning Act Order which failed to be confirmed by the secretary of State as the development was substantially complete, Jelson Limited have now applied for the diversion under the provisions of	7
	Leicestershire County Council	Footpath Y95	Gilmorton	The Figure 35 ACL.  As the developer has not constructed the new public footpath in quite the right place, he has had to apply for a revised disaction.	∞
1	Leicestershire County Council	Footpath N69	Ibstock	This diversion is sought by the Forestry Commission, in relation to the extension of the Sence Valley country Park and the desire to divert the footpath to follow a new woodland corridor	6
	North West Leicestershire District Council	Footpath P11	Blackfordby	A public path diversion sought to enable a housing development to proceed.	10
I	Leicestershire County Council	Footpath P21	Ashby de la Zouch	This is an application to divert a footpath in order to improve site security for Willesley Scout site and Willesley Park Golf Club. It will however take the new path past Willesley Lake.	11
	Leicestershire County Council	Footpath I56	Syston	Pukka Pies Ltd. Have applied for part of Footpath IS6 at their Syston site to be extinguished on safety grounds, the company's concem being increased risk of accidents involving HGVs. forklifts and members of the public.	12
	Leicestershire County Council	Footpath S89	Shackerstone	Although Planning Permission was granted for this development in Shackerstone, no application was made to the district council for an Order to divert the affected footpath. The developers have now applied to the county council for a Highways Act order to rectify the situation.	13
1	Leicestershire County Council	Footpath Y52	Gilmorton	A diversion is sought to re-align the public footpath on a new tarmacadamed pathway associated with a new housing development. This application has been made under the Highways Act rather than the Town & Country Planning Act as it was considered to not be strictly necessary to enable development to take place.	14
	North West Leicestershire District Council	Footpath N59	Coalville	Carbide Properties Ltd have applied for this diversion under the provisions of the Town & Country Planning Act to enable the development of a commercial/employment unit.	15
1	Leicestershire County Council	Footpath L74	Lockington & Hemington	Network Rail have applied for a diversion of Footpath L74 in connection with the development of the new East Midlands Gateway.	16
	North West Leicestershire District Council	Footpaths P71 and P73	Oakthorpe & Donisthorpe	A public path diversion sought to enable a housing development to proceed.	17
	Leicestershire County Council	Footpath Y95	Gilmorton	An application to divert the footpath away from a house around three sides of the adjacent paddock. (A more detailed proposal plan is being sought from the applicant)	18







Footpath to be diverted

Alternative new footpath A-C-D-E-F-G-B

Footpaths unaffected N

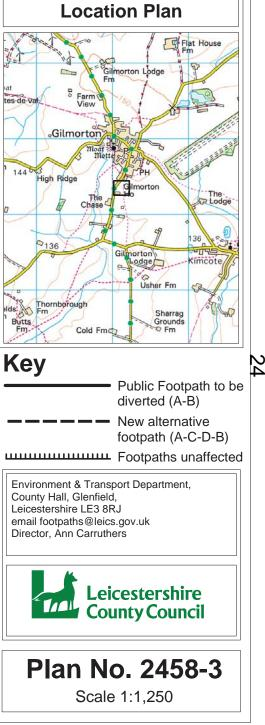
### **APPENDIX 7**

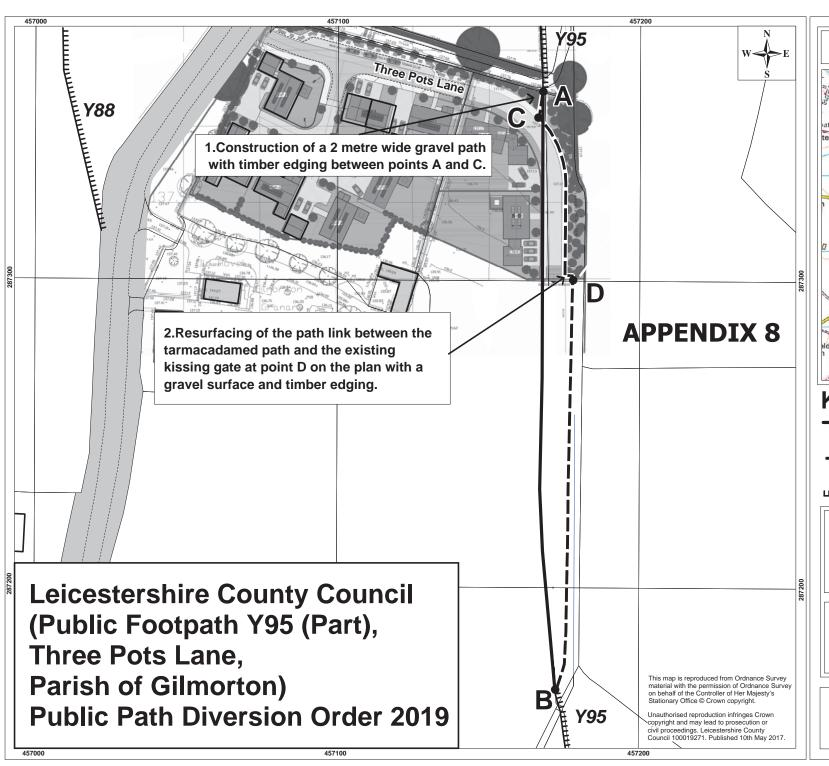
### **Applicant: Jelson Limited**

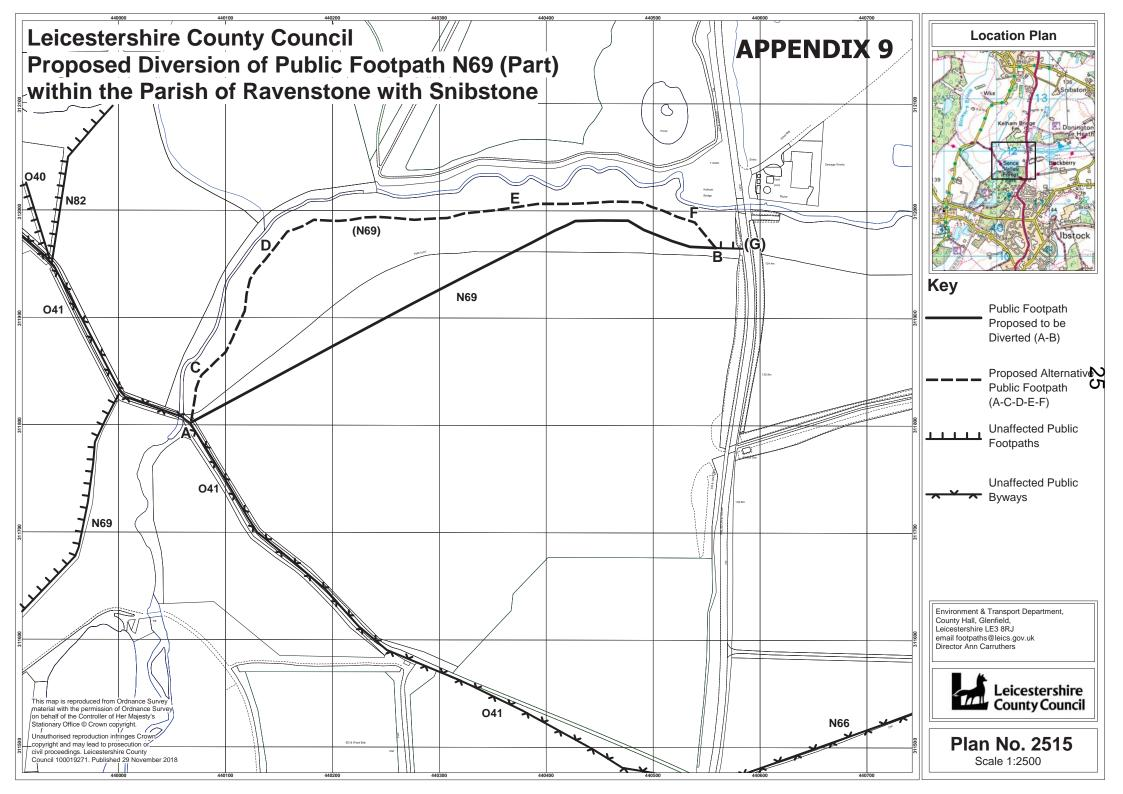
Environment & Transport Department, Leicestershire County Council. County Hall, Glenfield, Leicestershire LE3 8RJ email footpaths@leics.gov.uk Ann Carruthers, Director.

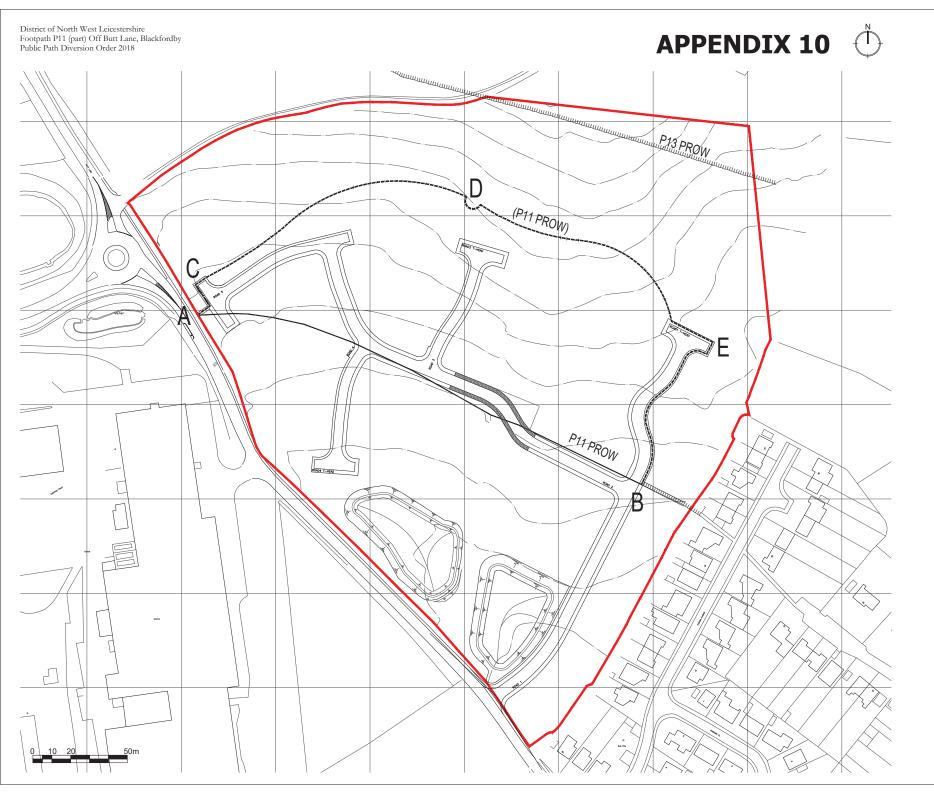


Plan No.2374/HA/02











LEGEND

Footpath to be diverted PROW P11 (A-B)

Alternative Footpath PROW P11 (A-C-D-E-B)

Unaffected public footpath

6

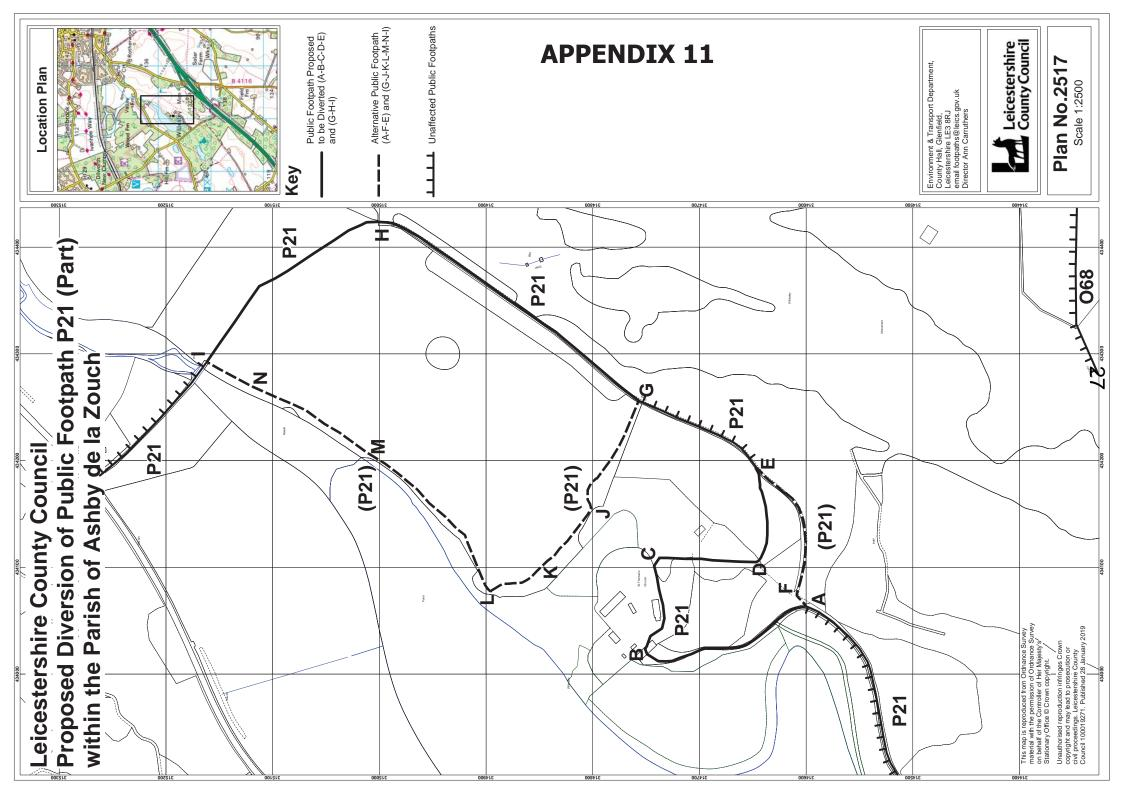


f: 01530 261 444 F:01530 267 101 www.davideonsgroup.co.uk E: info@davideonsgroup.co.uk

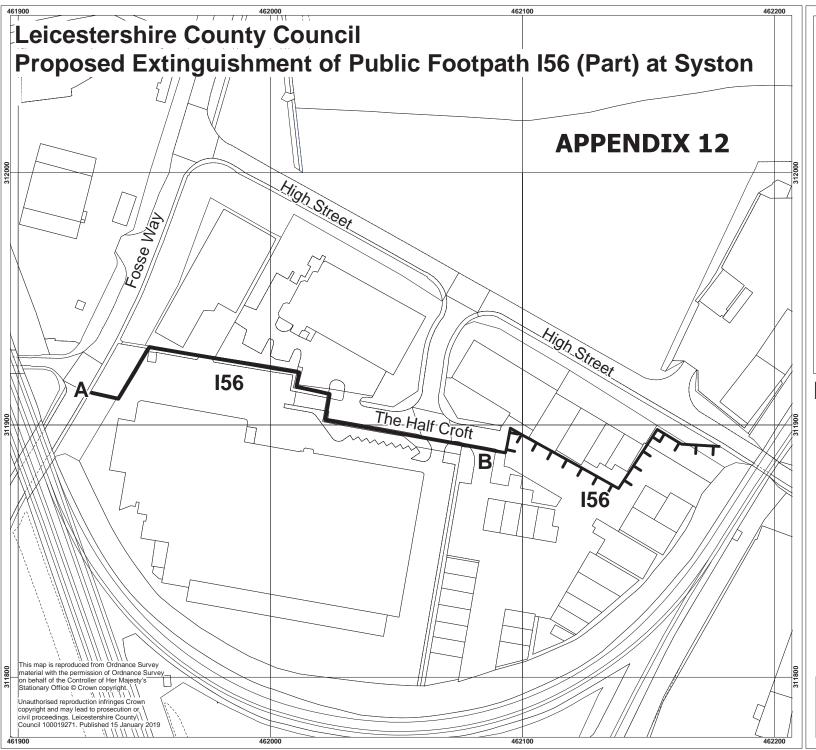
Land Off Butt Lane, Blackfordby

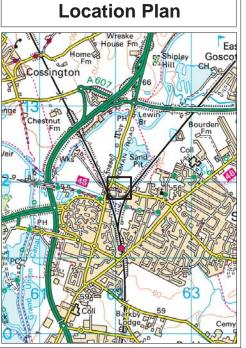
Footpath Diversion	Plan
Ot. Biopping Lougust	o- CIS

== Sep' 2018 === 1:1250 === -











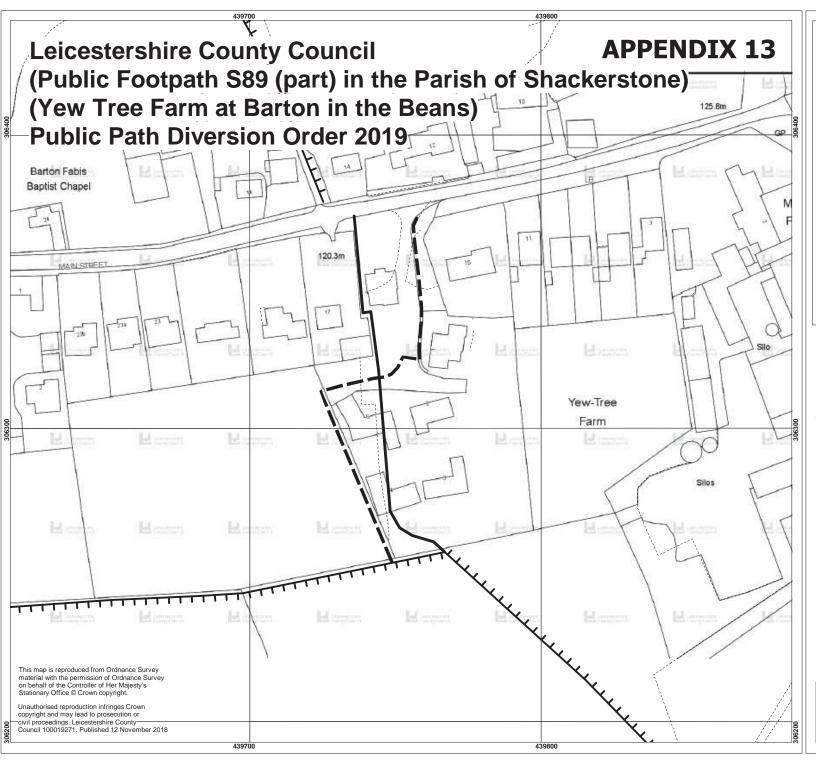
Footpath Proposed to be Extinguished A-B

**Unaffected Public Footpath** 

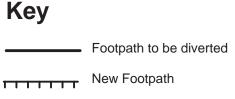
Environment & Transport Department, County Hall, Glenfield, Leicestershire LE3 8RJ email footpaths@leics.gov.uk Director Ann Carruthers



**Plan No. 2518** 





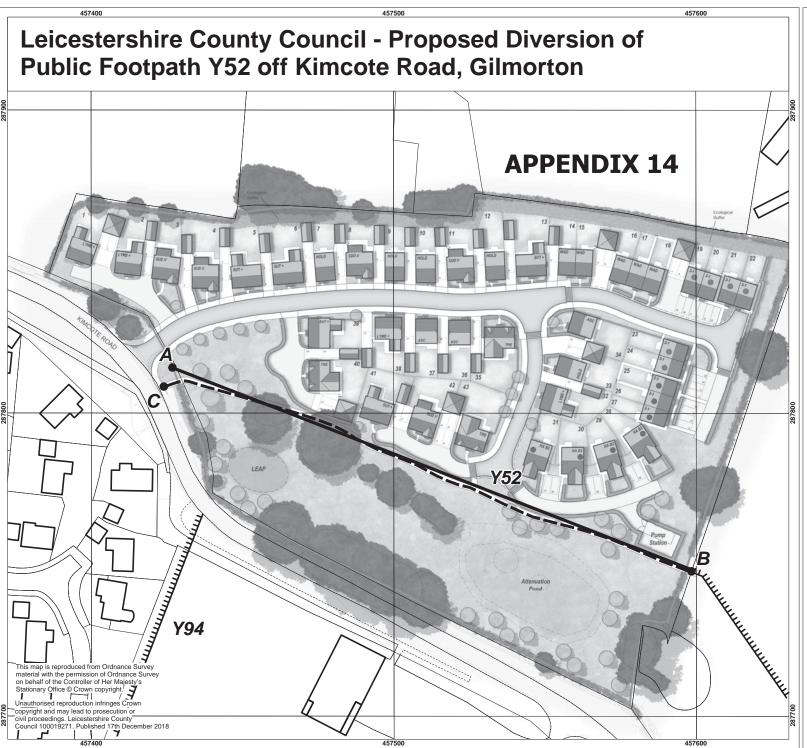


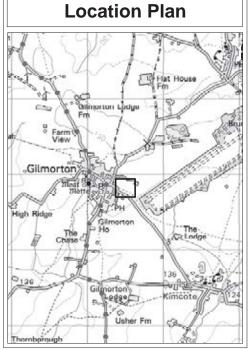
Other Footpaths

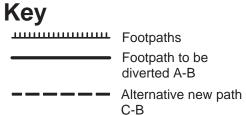
Environment & Transport Department, County Hall, Glenfield, Leicestershire LE3 8RJ email footpaths@leics.gov.uk Director Ann Carruthers



Plan No. 2519 P







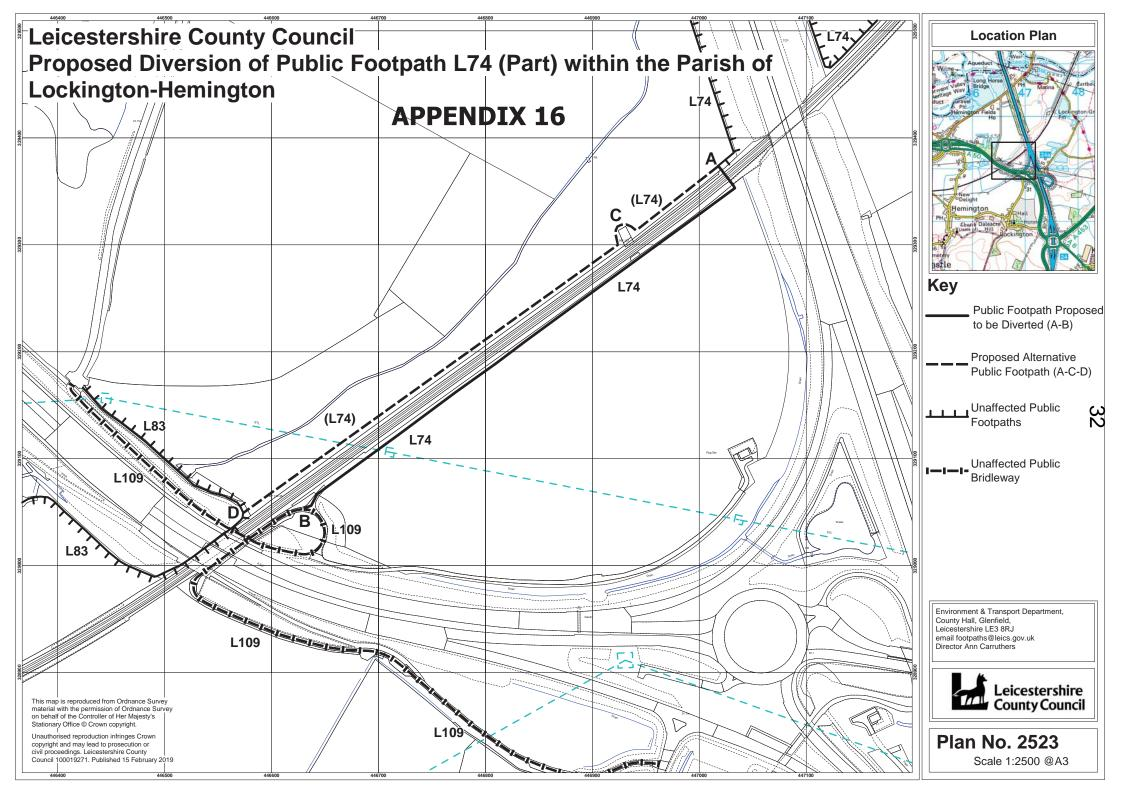
Environment & Transport Department, County Hall, Glenfield, Leicestershire LE3 8RJ email footpaths@leics.gov.uk Director Phil Crossland

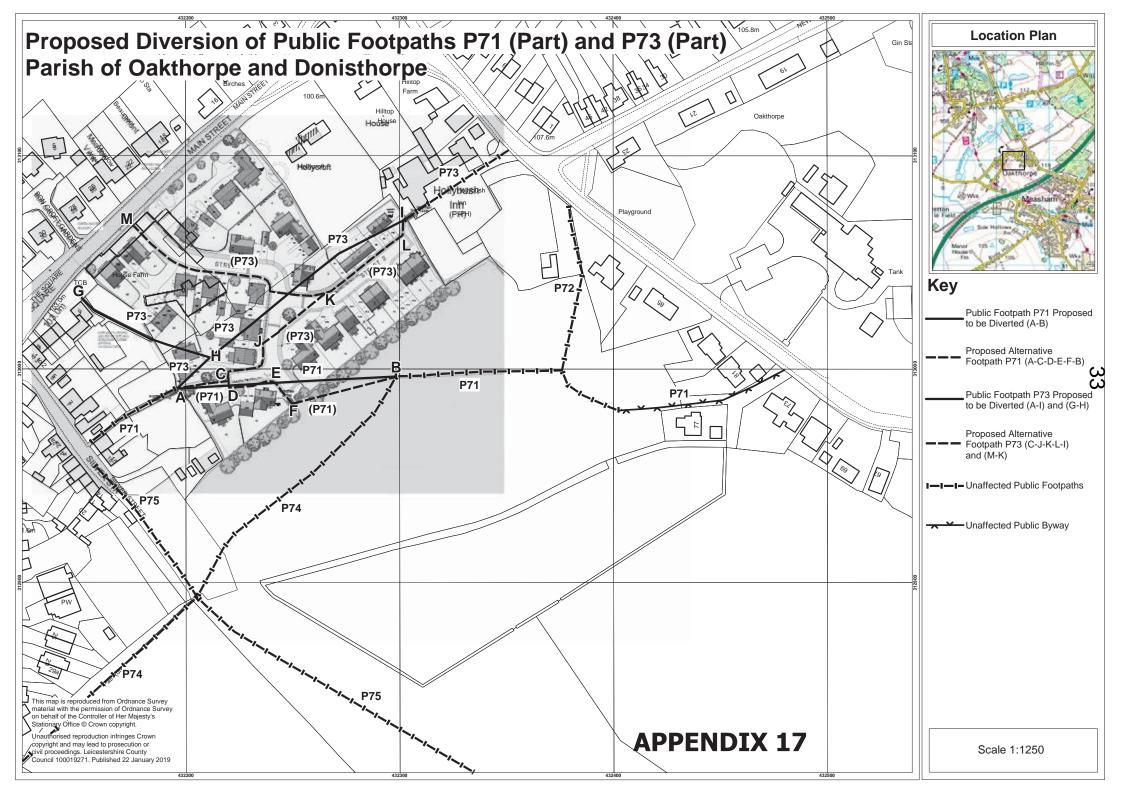


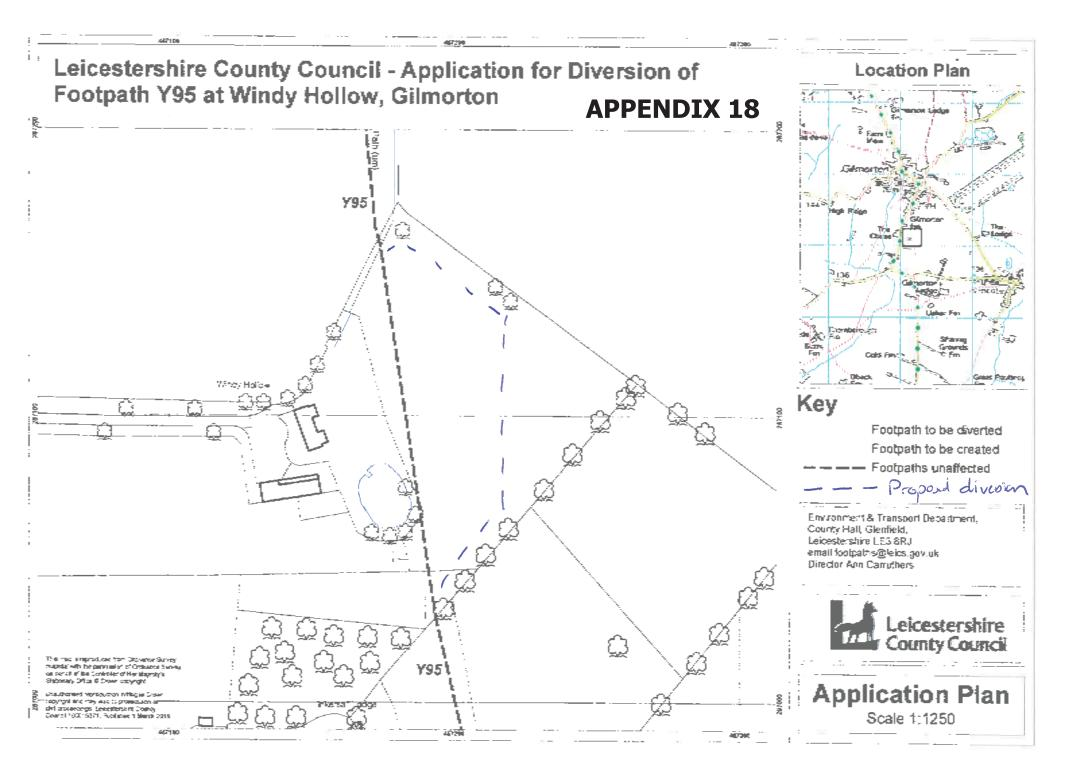
Plan No. 2520-P

District of North West Leicestershire, within the ward of Bardon, Footpath PROW N59 (Part), Public Footpath Diversion 2019 KEY: **APPENDIX 15 UNAFFECTED PUBLIC FOOTPATH** шш N59 (A-C) PROPOSED ALTERNATIVE FOOTPATH (C-D-E) **EXISTING FOOTPATH N59 TO BE** DIVERTED (C-B) LOCATION PLAN @ 1:2500  $\frac{\omega}{\omega}$ Tungsten Properties Ltd Bardon Road Coalville ROW Footpath N59 Diversion Site Plan LOCATION PLAN BLOW UP status Planning Issue scale 1:1250 @ A4

job no. 2148 dwg no. P503 rev. C



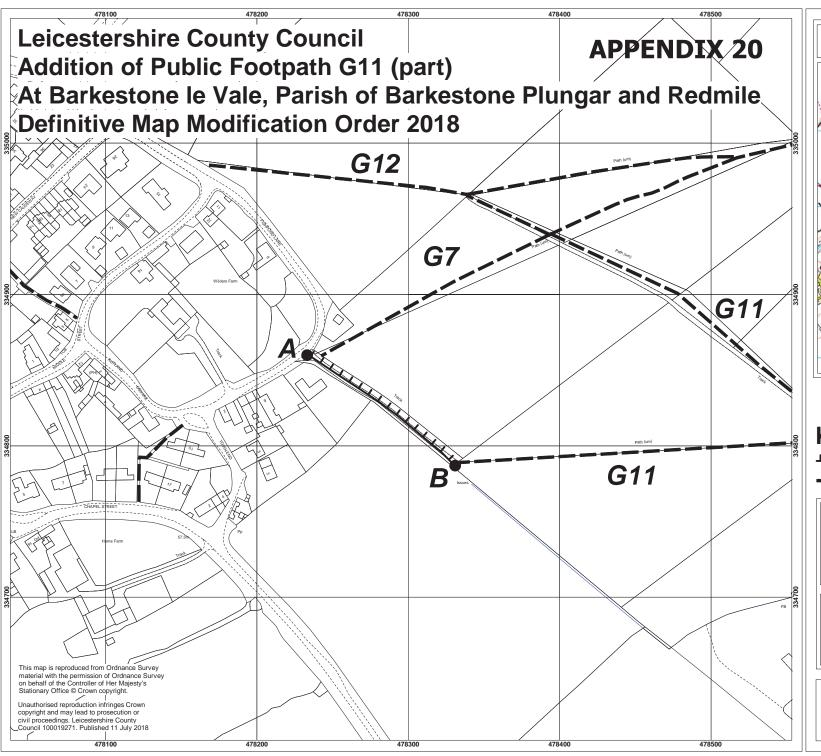


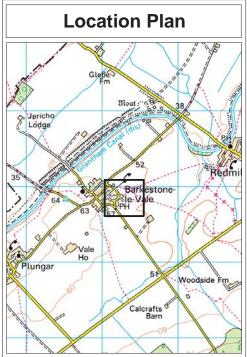


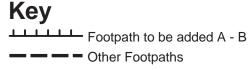
### **Modification Orders Confirmed Since October 2018**

Order No.	Order Type	Paths	Settlement	Notes	Appendix
M1084	Wildlife & Countryside Act 1981 Section 53(3)c(i)	Footpath G11	Barkestone le Vale	An application was received from the Leicestershire Footpath Association for the addition of this missing link/critical gap. Evidence was historical and documentary. Although one objection was received it was subsequently withdrawn and the Order was confirmed as an unopposed order.	20
M1123	Wildlife & Countryside Act 1981 Section 53(3)c(i)	Footpath D66	Twyford	An application was received from the Leicestershire Footpath Association for the addition of this missing link/critical gap. Evidence was historical and documentary. No objections were received so the Order was confirmed as an unopposed order.	21





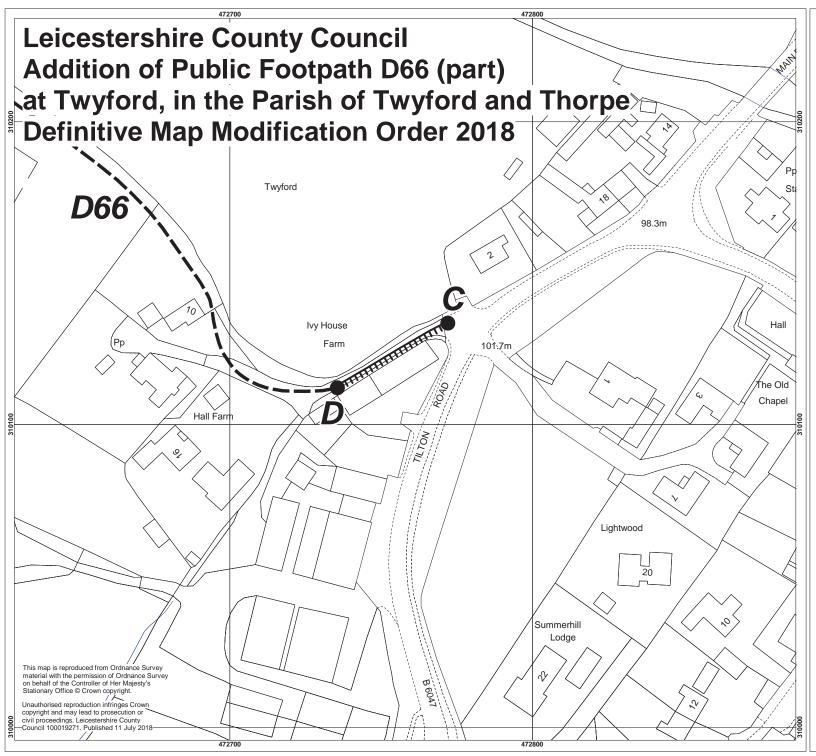


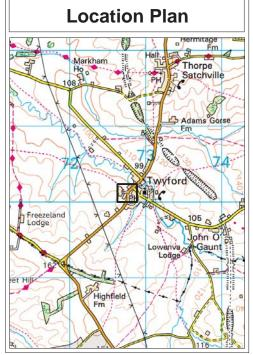


Environment & Transport Department, County Hall, Glenfield, Leicestershire LE3 8RJ email footpaths@leics.gov.uk Director Ann Carruthers



Plan No.M1084





### Key

Footpath to be Added

Existing Footpaths

### **APPENDIX 21**

Environment & Transport Department, County Hall, Glenfield, Leicestershire LE3 8RJ email footpaths@leics.gov.uk Director Ann Carruthers



**Plan No. M1123** 

### **Modification Orders Applied for Since October 2018**

Order No.	Order Type	Paths	Settlement	Notes	Appendix
M1167	Wildlife & Countryside Act 1981, Section 53(3)	I15	Barrow upon Soar & Cotes	Claimed missing link/extension from the current termination of Footpath I15 to the A60/Loughborough Road	23